
TOP OF BROADWAY COMMUNITY BENEFIT DISTRICT HISTORICAL MARKERS PROJECT: The purpose of this presentation is illustrate and garner Board of Supervisor approval for the placement of eleven (11) historical marker plaques in front of historical landmarks and in historical locations throughout the CBD as designated in the map below. Subsequent pages will provide more specific installation details:











17" x 12" Historical Plaque will be placed in the sidewalk on the north side of the building fronting Broadway

The plaque will be embedded in the sidewalk at the approximate location depicted by the red arrows above









17" x 12" Historical Plaque will be embedded in the sidewalk in the courtyard just outside of Specs at the approximate location depicted by the red arrows above











 $17" \times 12"$ Historical Plaque will be embedded in the sidewalk at the approximate location depicted by the red arrows above










 $17'' \times 12''$ Historical Plaque will be embedded in the sidewalk at the approximate location depicted by the red arrows above






17" x 12" Historical Plaque will be embedded in the sidewalk at the approximate location depicted by the red arrows above












17" x 12" Historical Plaque will be embedded in the sidewalk at the approximate location depicted by the red arrows above






17" x 12" Historical Plaque will be embedded in the sidewalk at the approximate location depicted by the red arrows above









17" x 12" Historical Plaque will be embedded in the sidewalk at the approximate location depicted by the red arrows above







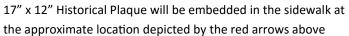




17" x 12" Historical Plaque will be embedded in the sidewalk at the approximate location depicted by the red arrows above













17" x 12" Historical Plaque will be embedded in the sidewalk at the approximate location depicted by the red arrows above

