

EASTERN NEIGHBORHOODS

Community Workshop Series

MARCH 20, 2007

Tonight's Agenda

6:10	Welcome, project schedule, how to stay involved
6:20	Comments from previous workshops
6:25	Plan Overview
6:40	Zoning Framework
6:50	Q and A
7:00	Public Benefits and Affordable Housing
7:15	Q and A

Eastern Neighborhoods Schedule



Participate & Give Us Your Input!

- Fill out the survey
- Comments from today's & previous workshops
- Get regular updates
- Drop-in during office hours
- E-mail / Write us
- Set up a meeting / appointment
- Let us know about your meetings
- Attend public hearings

PLAN OVERVIEW

Contents

Land Use
 Housing
 Open Space
 Transportation
 Urban Design
 Community Facilities
 Historic Resources



Note to readers: This draft area plan and included maps represents the Planning Department's oursent proposal, based on community outreach and technical analysis to date. As we contruct to listen to community concenses and refine our understanding of public benefits requirements, including alloridable housing needs, we may introduce modifications to some of these proposals at future community forums.



EASTERN NEIGHBORHOODS

MARCH 13, 2007

What is Land Use Planning?

Regulates how city land is used

Mission AREA PLAN



Planning Department establishes land use rules

How the Mission Area Plan Works

Part of the City's General Plan

Organized by:
Topical Sections
Objectives and Policies

Will guide city implementation actions

1. Land Use

Existing conditions

How the plan addresses this



2. Economic Development

Existing conditions

Mission AREA PLAN

How the plan addresses this





3. Housing

Existing conditions

How the plan addresses this
 Policy 3.4.2 Family Units
 Policy 3.8.1 Rent Control





4. Transportation

Existing conditions

How the plan addresses this








5. Open Space

Existing conditions

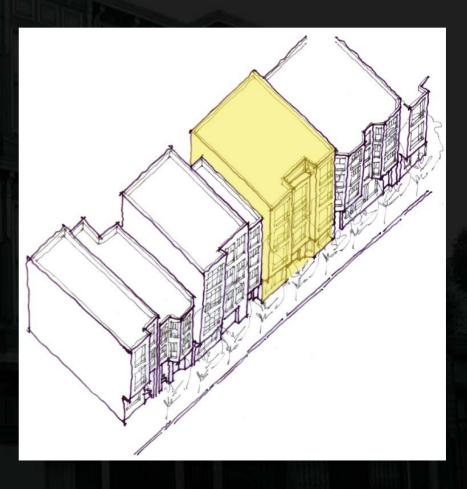
 How the plan addresses this



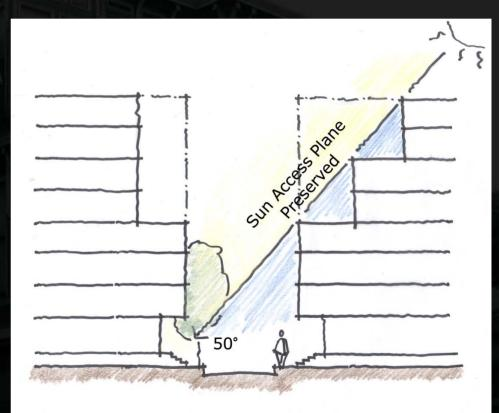




Refined Heights



Alley Controls



 Mission Public Realm Plan







6. Urban Design Existing Heights (page 39)



6. Urban Design Proposed Heights (page 40)



7. Community Facilities

- Provision
- Maintenance
- Enhance cultural institutions



8. Historic Preservation

Existing conditions

How the plan addresses this



ZONING FRAMEWORK

Mission Goals Summary

- Preserve diversity and vitality of the Mission
- Increase the amount of affordable housing
- Preserve and enhance existing PDR businesses
- Preserve and enhance the unique character of the Mission's distinct commercial areas

(more...)

Mission Goals Summary

(cont...)

- Promote alternative means of transportation and create a more pleasant urban environment
- Improve existing and develop new community facilities and open space
- Minimize displacement

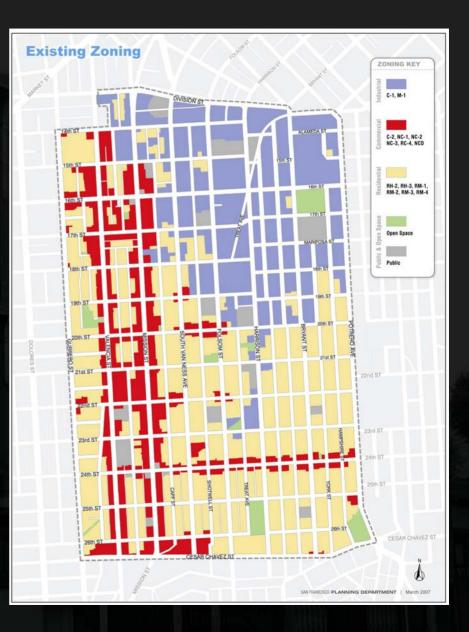
What is Zoning?

Tool for implementing the Plan

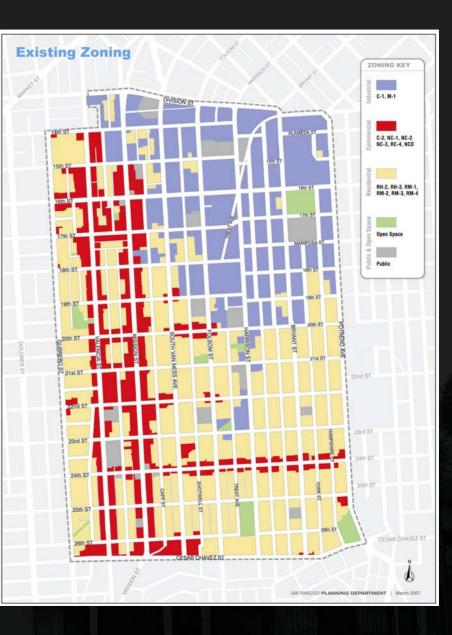
- Map
- Zoning Controls



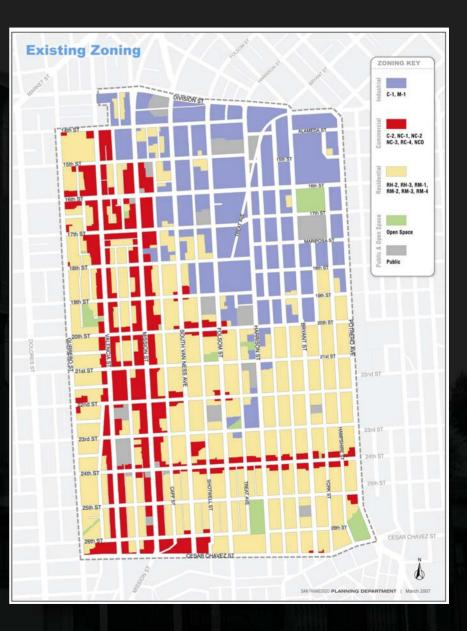
- Industrial
- Neighborhood
 Commercial
- Residential



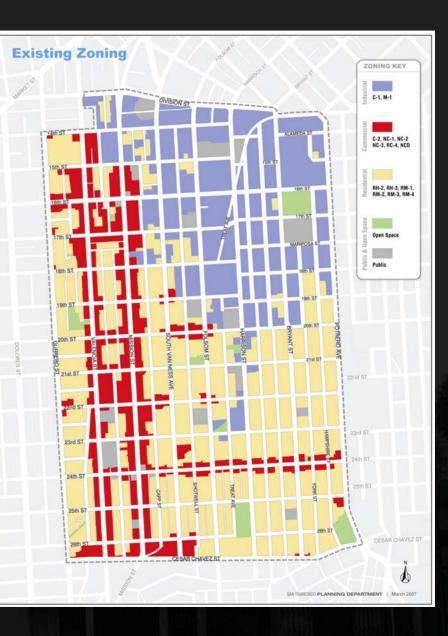
Industrial



Neighborhood Commercial



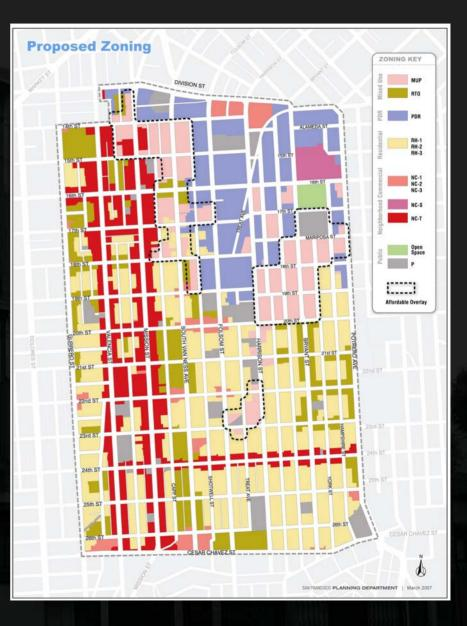
Residential



AREA PLAN

Mission

- Production Distribution Repair (PDR)
- Mixed Use PDR
- Neighborhood
 Commercial Transit
- Residential Transit
 Oriented (RTO)

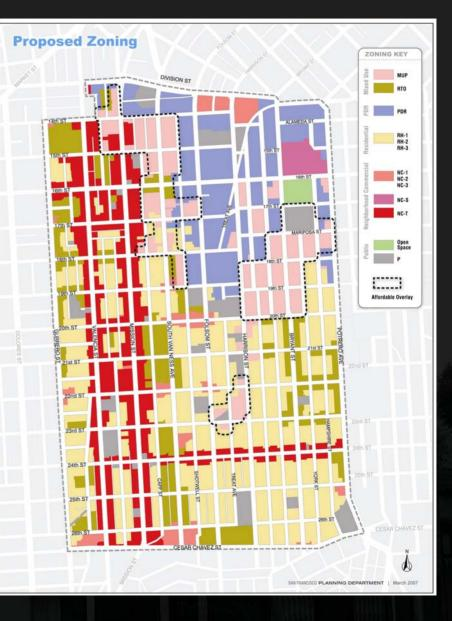


AREA PLAN

Production Distribution Repair (PDR)

Mission



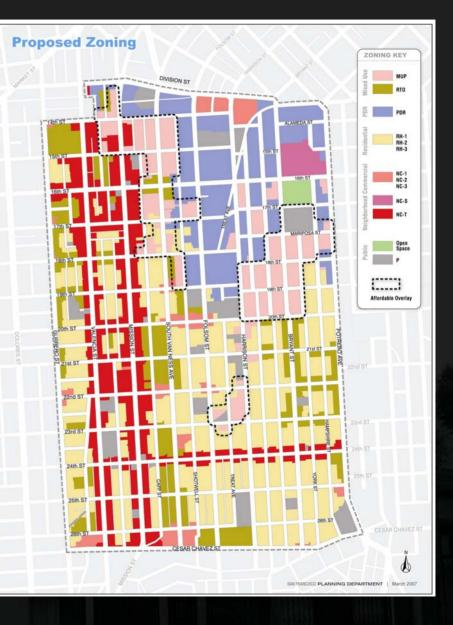


AREA PLAN

Mission

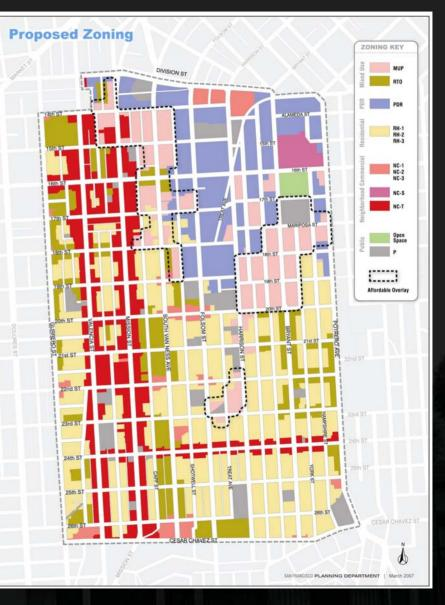
Mixed Use – PDR





Neighborhood Commercial - Transit





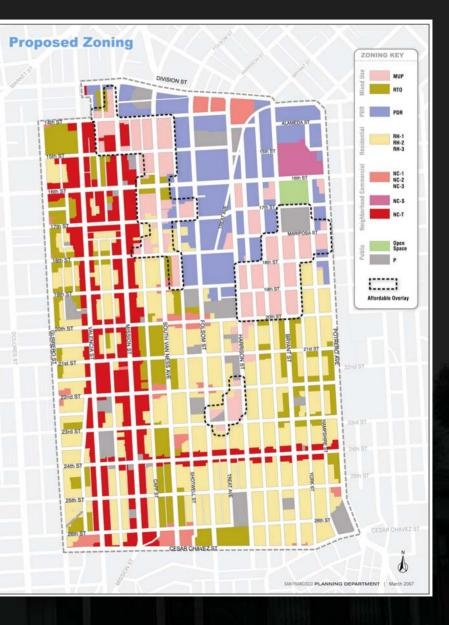
Mission

Proposed Zoning

AREA PLAN

Residential Transit Oriented (RTO)





Zoning Summary

Existing...

Industrial Areas

Proposed... PDR, MU-PDR

NC-T

Neighborhood Commercial Areas

Housing Areas

Generally remains the same; some goes to **RTO**

PUBLIC BENEFITS & AFFORDABLE HOUSING

Community Goals

Mission AREA PLAN

- Increased Affordable and Family Housing
- Business and Employment Opportunities
- Improve Public Transit
- Open Space that meets the needs of the community
- Support of Neighborhood Businesses
- Community and Human Services



Public Benefit Zoning Concept

Mission AREA PLAN



Public Benefit Zoning - how it works

- ASSESSING THE COMMUNITY'S NEEDS
 - Consultant Needs Assessment
- QUANTIFYING THE COMMUNITY'S NEEDS
 - Stated Community Goals

Mission AREA PLAN

- Impacts of New Housing
- MEETING THE COMMUNITY'S NEEDS
 - Public Benefits Package

PUBLIC

BENEFITS

PACKAGE

Public Benefit Zoning - how it works

METHODS

Revenue Dedication

Land Use & Zoning

Impact Fees

Benefit Districts

Infrastructure Financing



Priorities?

AFFORDABLE HOUSING!

- Parks & Recreation Spaces
- Schools
- Libraries
- Police & Fire
- Child Care
- Health Care Facilities
- Social and Human Services: Job Training
- Arts & Cultural Facilities
- Neighborhood Shops & Services
- Streets, Sidewalks, Bicycle and Pedestrian Facilities
- Transit
- Historic Preservation

FOCUS ON AFFORDABLE HOUSING

Existing Housing Conditions in the Mission

- 60,000 people live in the Mission, about half are immigrants
- Family sizes are much larger and incomes are much lower than other parts of the City
- 80% rent and are vulnerable to displacement

Existing General Plan Housing Policies

- Provide More Affordable Housing
- Increase sites for affordable housing
- Expand financial resources for affordable housing

A Primary Goal of the Eastern Neighborhoods Planning Process = *Increase Affordable Housing*

Current Affordable Housing Strategies

- Inclusionary housing requirements of 15% or more
- City-sponsored construction of new affordable units.
- Demolition policies to preserve existing affordable housing



Community Priorities

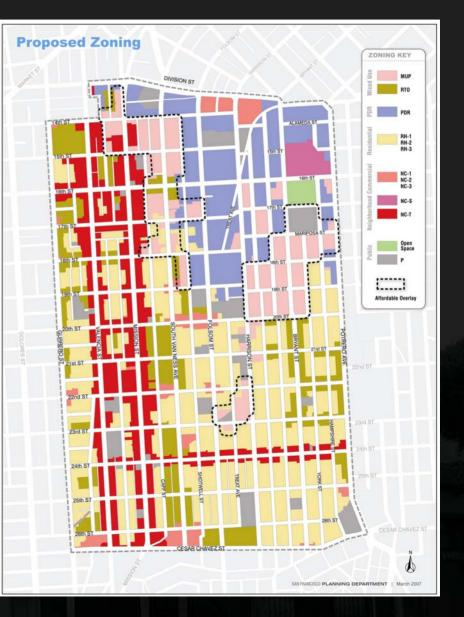
Coordination with Mayor's Office of Housing
Plan for housing that meets community's needs

Preserve existing housing
Develop new rental housing
Develop family housing

Plan to acquire – and pay for - sites for new housing.

Proposed Affordable Housing Strategies

- Increased Inclusionary Requirements
- Affordable Housing Priority Areas
- Increased Funding for New Affordable Housing



Sign up on the mailing lists to stay informed! We need your input!

Mission AREA PLAN

THANKS FOR COMING!